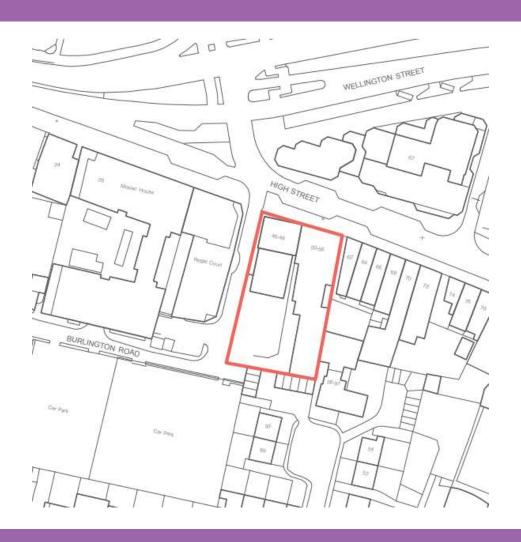
# 46 – 56 High Street, Slough, SL1 1EL

Ref: P/20153/000

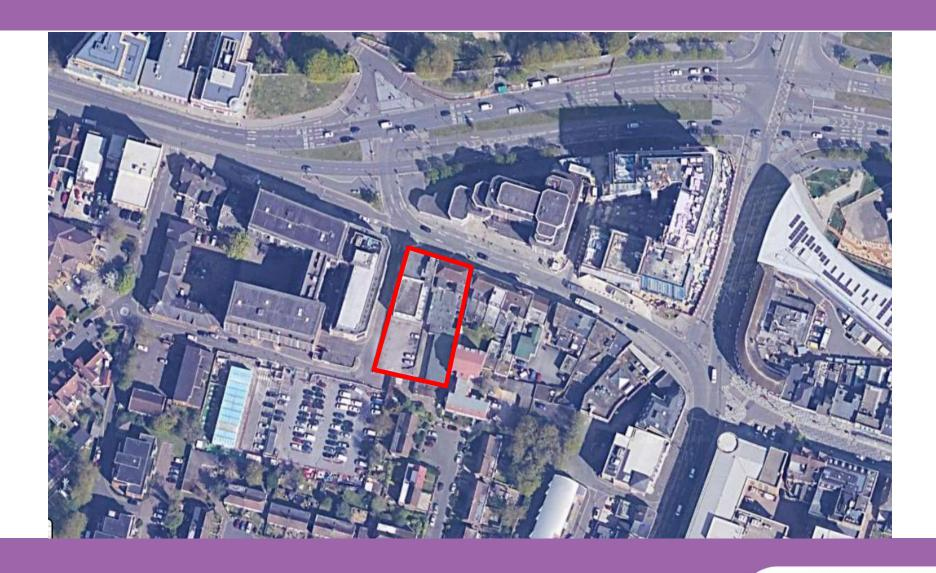


#### 2 - Site location





### 3 - Aerial context





#### 4 – Street view of site





# 5 – Google Streetview of wider context





### 6 - View on High Street to the east





# 7 - View from Burlington Avenue





#### 8 – View east across the rear of the site





#### 9 - View from Beechwood Gardens





### 10 – Proposed Site block plan



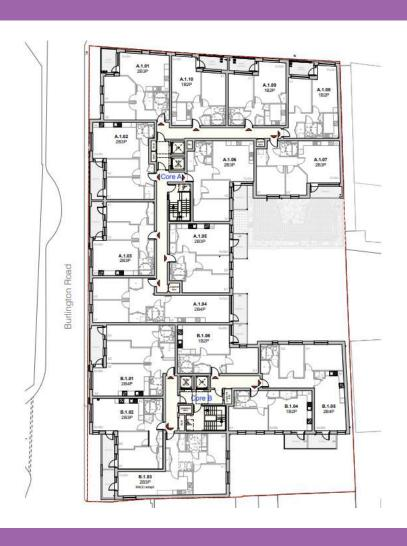


### 11 - Proposed lower and upper ground floor





# 12 – Proposed first - fourth floor plan





#### 13 – Proposed fifth and sixth floor plan





# 14 – Proposed 4<sup>th</sup> floor plan





#### 15 - Proposed northeast (front) elevation





#### 16 - Proposed northwest (side) elevation





### 17 - Proposed southwest (rear) elevation





#### 18 – Proposed southeast (side) elevation





#### 19 – Proposed streetscene



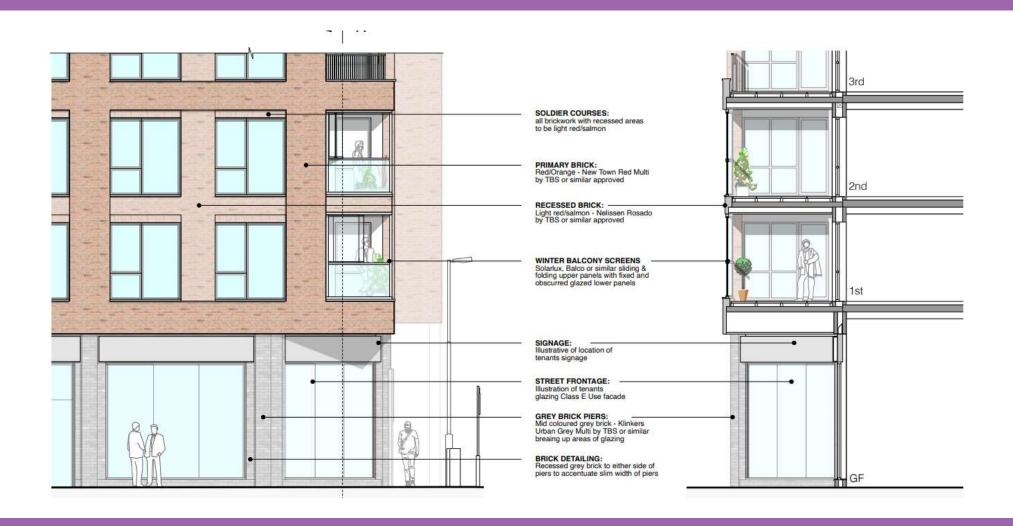


### 20 – Proposed detailing lower floors





### 21 – Proposed detailing lower floors





### 22 – Proposed detailing upper floors





# 23 – CGI from Wellington Street





#### 24 – CGI from Beechwood Gardens





# 25 – CGI from High Street



